Why You Should Read This: The document below reviews the environmental impact likely from a project. This project is planned to be federally funded through your tax dollars; therefore, you are entitled to take part in its review. If you have concerns about the environmental impact of this project, raise them now. We encourage public input in this decision making process.



3/28/2024

To: All Interested Citizens, Government Agencies, and Public Groups

An environmental review has been performed based on the procedures for implementing the National Environmental Policy Act (NEPA), for the proposed agency action below:

Applicant: City of West Point County: Lee State: Iowa SRF Number: FS-56-24-DWSRF-033 Iowa DNR Project Number: W2023-0620

Other Federal Funding: Miller-Meeks Community Project Funding FY25.

The City of West Point, Iowa is planning an upgrade to their drinking water distribution system. The proposed project includes two separate locations for water main construction. Two (2) locations will be to replace the existing water main with 6" PVC water main. The current SUDAS specifications at the time of bidding will be used for construction methods. These two projects will replace 2,000 LF of existing water main and start around August 2024.

Install 1,100 LF of 6" PVC water main on 4th St from E Ave to G Ave Install 900 LF of 6" PVC water main on 5th St from H Ave to G Ave and on G Ave from 5th St. to 6th St

West Point has applied for financial assistance through the State Revolving Fund (SRF) loan program to build the project. SRF is a program authorized by the Environmental Protection Agency (EPA) and administered by the Iowa Department of Natural Resources (DNR) in partnership with the Iowa Finance Authority.

The proposed project was reviewed for eligibility for a categorical exclusion from NEPA review specified in the 40 CFR (Code of Federal Regulations) Part 6.204. The project meets all criteria described in the above reference and was determined that this project is eligible for a categorical exclusion. Consequently, a preliminary decision has been made that a Finding of No Significant Impact (FNSI) will not be prepared.

Justification for granting categorical exclusion:

- The project as proposed is solely directed toward minor upgrading or minor expansion of system capacity, rehabilitation of the existing system and system components, or construction of new minor ancillary facilities adjacent to or on the same property as existing facilities.
- This project will not involve new or relocated discharges to surface or ground water.
- This project will not result in substantial increase in the volume or the loading of pollutant to the receiving water.
- The project will not serve a population 30% greater than the existing population.
- The project is not directly or indirectly involved or related to upgrading or extending infrastructure systems primarily for the purposes of future development.
- The project is not counter to the state, or other regional growth plan or strategy.
- The proposed action is not known or expected to have potentially significant environmental impacts on the quality of the human environment either individually or cumulatively over time.
- The proposed action is not known or expected to have disproportionately high and adverse human health or environmental effects on any community, including minority communities, low-income communities, or federally-recognized Indian tribal communities.
- The proposed action is not known or expected to significantly affect federally listed threatened or endangered species or their critical habitat.
- The proposed action is not known or expected to significantly affect national natural landmarks or any property with nationally significant historic, architectural, prehistoric, archeological, or cultural value, including but not limited to, property listed on or eligible for the National Register of Historic Places.
- The proposed action is not known or expected to significantly affect environmentally important natural resource areas such as wetlands, floodplains, significant agricultural lands, aquifer recharge zones, coastal zones, barrier islands, wild and scenic rivers, and significant fish or wildlife habitat.
- The proposed action is not known or expected to cause significant adverse air quality effects.
- The proposed action is not known or expected to have a significant effect on the pattern and type of land use (industrial, commercial, agricultural, recreational, residential) or growth and distribution of population including altering the character of existing residential areas, or may not be consistent with state or local government, or federally-recognized Indian tribe approved land use plans or federal land management plans.
- The proposed action is not known or expected to cause significant public controversy about a potential environmental impact of the proposed action.
- The proposed action is not known or expected to be associated with providing financial assistance to a federal agency through an interagency agreement for a project that is known or expected to have potentially significant environmental impacts.
- The proposed action is not known or expected to conflict with federal, state or local government, or federally-recognized Indian tribe environmental, resource-protection, or land-use laws or regulations.

The Department of Natural Resources shall revoke the categorical exclusion and shall require a full environmental review if, subsequent to the granting of an exclusion, the state determines that:

- The proposed project no longer meets the requirements for a categorical exclusion due to changes in the proposed project; or
- New evidence reveals that serious local or environmental issues exist; or
- Federal, State, local or tribal laws are being violated.

CX Page 3

City of West Point

This action is taken on the basis of a careful review of supporting information that is on file at the Department of Natural Resources' Des Moines, Iowa office. This information is available upon request. This Department will not take any administrative action on the project for at least thirty (30) calendar days from the above date. Persons disagreeing with the above environmental decision may submit comments to the Department during this period. Your comments can be sent to <u>SRF-PC@dnr.iowa.gov</u> or directly to me at <u>James.Boatright@dnr.iowa.gov</u> or (515) 782-2473.

Sincerely,

James Boatright Environmental Review Specialist 502 E 9th St Des Moines, IA 50319-0034

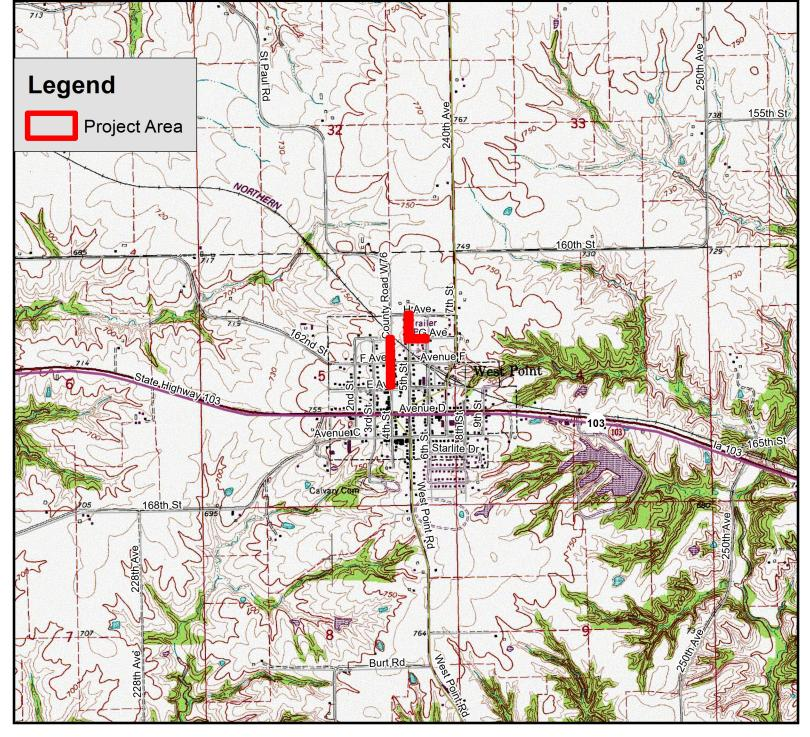
Enclosure: Project Map

Distribution

List (email):

Richard Teed Edward Boling, Council on Environmental Quality Jake Hansen, Iowa Department of Agriculture and Land Stewardship Ken Sharp, Iowa Department of Public Health Sarah Petersen, Iowa Department of Public Health Dan Narber, Iowa Economic Development Authority Alicia Vasto, Iowa Environmental Council Michael Schmidt, Iowa Environmental Council Tracy Scebold, Iowa Finance Authority Tony Toigo, Iowa Finance Authority Lee Wagner, Iowa Finance Authority Mickey Shields, Iowa League of Cities Jane Clark, Sierra Club Josh Mandelbaum, Environmental Law and Policy Center Kate Sand, USDA Rural Development Tokey Boswell, USDOI, National Park Service, Midwest Region Kraig McPeek, Fish and Wildlife Service, Rock Island Field Office Ann D'Alfonso, USEPA Region VII Kelly Beard-Tittone, USEPA Region VII Daily Gate City

Topographic Map West Point Municipal Water System 2023 Water Main Improvements West Point, IA (Lee County, Iowa)



Feet 0 1,100 2,200 3,300 4,400 5,500

SIAIE REVOLVING FUND

IOWA

Scale: 1 inch = 2,000 feet USGS 7.5 Minute Quadrangle: West Point Section: 05, Township: T68 N, Range: R05 W Date: 1975

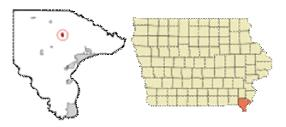
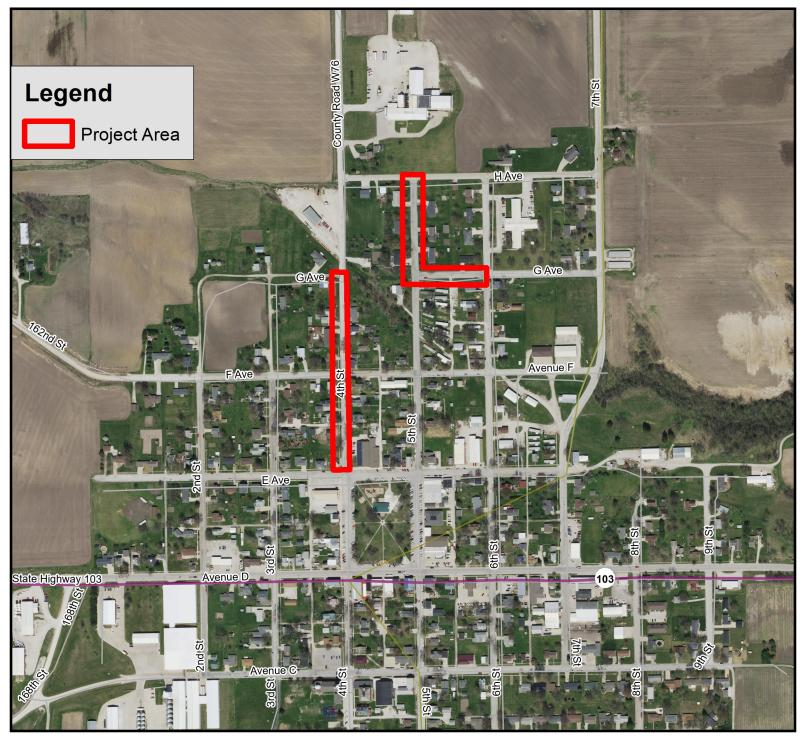


Image source: Wikipedia, 2023.



Aerial Map West Point Municipal Water System 2023 Water Main Improvements West Point, IA (Lee County, Iowa)



Feet 540 0 270 810 1,080 1,350

Scale: 1 inch = 500 feet **USGS 7.5 Minute Quadrangle: West Point** Section: 05, Township: T68 N, Range: R05 W Date: 1975

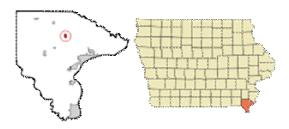


Image source: Wikipedia, 2023.